State of the Legacy: interrogating a decade of 'Olympic regeneration' in east London

Participatory Action & Arts Research around the Olympic Park: from citizen science to socially engaged practice

Graeme Evans & Ozlem Edizel









Participatory – PAR/PAR

Participatory Action Research


- it is driven by participants (a group of people who have a stake in the issue being researched), rather than an outside sponsor, funder or academic
- it offers a democratic model of who can produce, own and use knowledge
- it is collaborative at every stage, involving discussion, pooling skills and working together
- it is intended to result in some action, change or improvement on the issue being researched
- Follows a Cycle: *Planning, Action, Reflection, Evaluation*
- PAR is an approach not a method; including Participatory Arts...

...Participatory Arts Research

- Participatory arts research involves the process of research/action (art production/engagement) and reflection on a phenomenon, issue or expressed problem
- often site, community and thematic based
- uses participatory art & design activities and experiences
- promotes creative agency in participants
- findings of the research can confirm that participatory arts can be a transformative, facilitating tool for stimulating relational knowledge and critical consciousness, making the research process a shared experience of collaboration and learning

Methods & Practice

- 1. Governance and stakeholder mapping
- 2. Walking and static interviews Map walks, cycles; route maps with local groups (London Wildlife Trust, Thames Water, LB Waltham Forest/Hackney, LLDC, Canals Trust) & rangers, birders, anglers, local communities and (non)-users; guided walks/surveys
- **3. Secondary data textual analysis** archive of community consultation documents and social media data (from platforms: official/non-official Twitter, Facebook, YouTube, Instagram accounts re. these hydro sites); spatial data analysis & mapping (GIS)
- **4. Cultural mapping/GIS participation** surveys & workshops with local communities regarding access, use, safety, perceptions/ecosystems values & heritage around Olympic Park, Lee River/Canal, Hackney Wick, Fish and Three Mills Islands
- **5.** Collaborative community engagement events/festivals (Hackney Wick CC Festivals, Love the Lea (Walthamstow Marshes), Hidden (New)River, National Mills Festival, London Architecture Festival (Three Mills)
- **6. Co-designed installations** design/citizen science: *Active Energy* Turbine @Three Mills, water quality/sediment sampling, Wetlands Exhibition; architecture student heritage re-use design project and exhibitions @Three Mills; Water Turbine Aerator refurbished and installed by Aquatic Centre, Olympic Park + Geezers workshops with Bow School design and constructing models of turbines, launch in Park.



Hackney Wick & Fish Island Connected Communities Festival





JUNE 26-28 - HACKNEY WICK
Curated by REBECCA FEINER











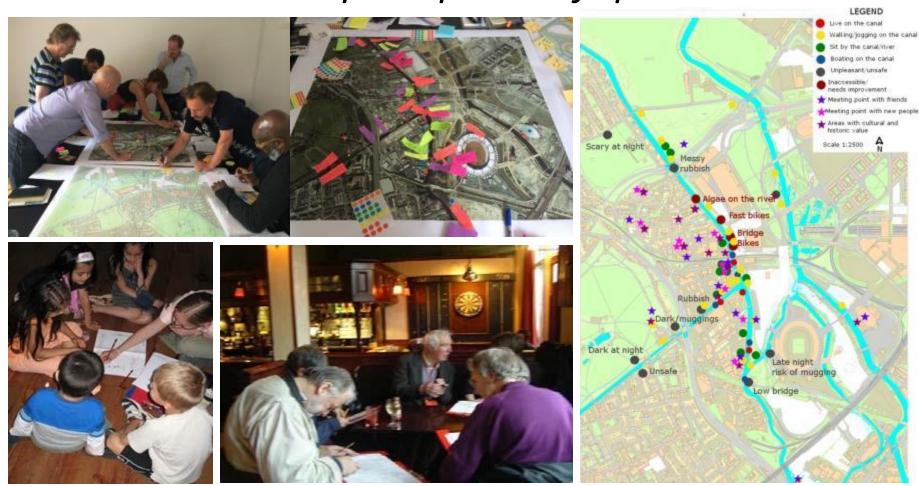






Cultural Mapping

Using visualisation and participation to capture uses and perceptions of space





Mapping Analysis



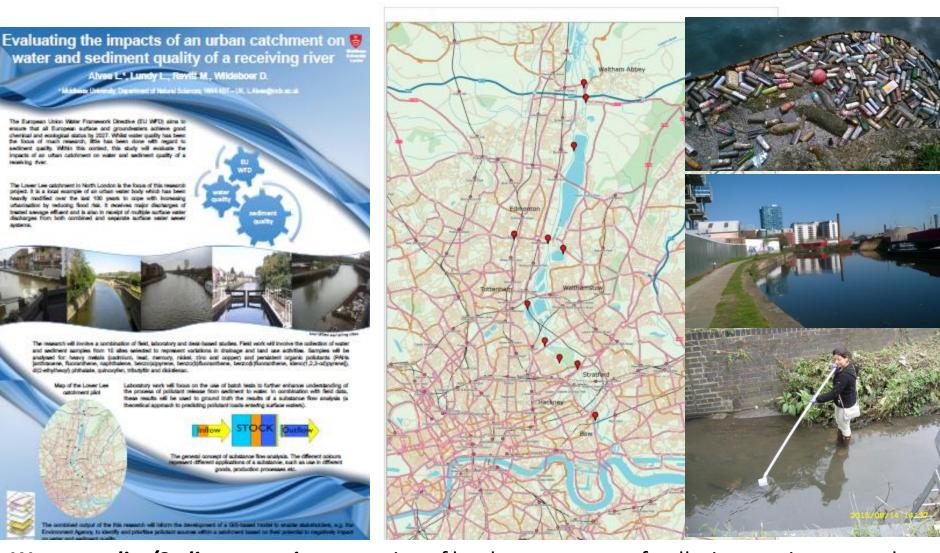
The river Lea is one of the most polluted rivers in the UK. Recent storm water surges (after a long dry spell) washed pollutants from the roads into the Lea killing hundreds if not thousands of fish (the pollutant





The River Lea is one of the most polluted rivers in the UK.
Raw sewage and waste water flows through the Lea Valley every day.

Water & Sediment quality sampling



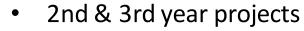
Water quality/Sediment testing, mapping of land-use, sources of pollution, environmental impacts and community engagement (site catchments); touring exhibition and visualisation of results – sediment=heavy metals but not recorded in official measure of water quality...

Waterside heritage re-use design

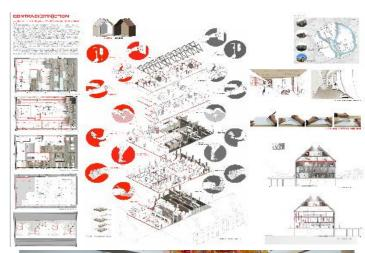








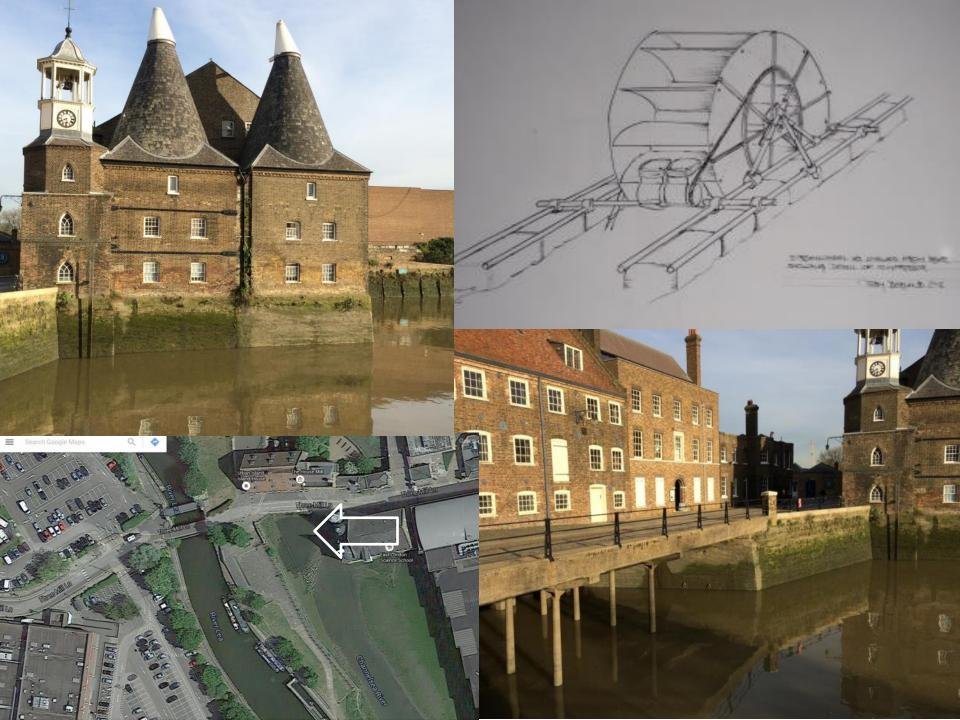
- Exhibition @ Hub 67 Centre
- London Festival of Architecture @ Three Mills



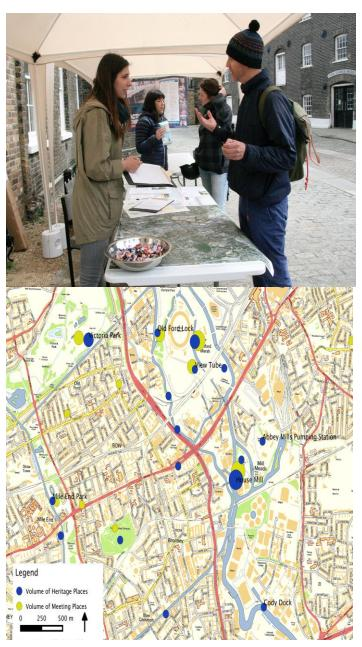


Active Energy and The Geezers at Three Mills, Bow





Community engagement and heritage mapping at Three Mills















Phase II

Water Turbine redesigned and relocated to Aquatic Centre; Workshops with Bow School and launch in Olympic Park



Publications

(2023 in progress) London 2012 (4thedn.) & 3rdedn (2017) London 2012. In: Gold & Gold (eds) Olympic Cities: City Agendas, Planning and the World's Games, 1896-2020. Routledge: 378-399

(2021) Community Engagement in Climate Change Policy: The Case of Three Mills East London, In: Governance of Climate Responsive Cities - Exploring Cross-Scale Dynamics. Springer: 59-78

(2018) Hydrocitizenship: concepts and insights from the Lee Valley. In: *Rivers and Society*, Routledge: 202-19

(2017) Participatory Mapping. In: Co-Production and Social Justice. Policy Press: 119-135

(2017) The role of culture, sport and heritage in place shaping. London: DCMS CASE Evidence

(2017). The Edge Condition - Re-Use of Industrial Heritage on Urban Waterfronts: A Case of London's Second River. *Interventions I Adaptive Reuse* (*Int I AR*), 8, 26-33.

(2016) The Lee Valley: an industrial river system and heritage landscape, In: *Necessit. Dell'oblio Patrimoni E Paesaggi Costruiti Dall'acqua*, University of Venice, Dipartimento di Culture del Progetto: 90-102

(2015) Cultural Mapping and Planning for Sustainable Communities. In: *Cultural Mapping as Cultural Inquiry*. Routledge: 45-68

(2014). Designing legacy and the legacy of design: London 2012 and the Regeneration Games. *Architectural Research Quarterly*, 18(4), 3534-366.

Questions

